





Beware of

false information!





Phone connections

may be difficult.

Contact people through SNS.

**Temporary Shelter** 

for Stranded Commuters

**Emergency** 

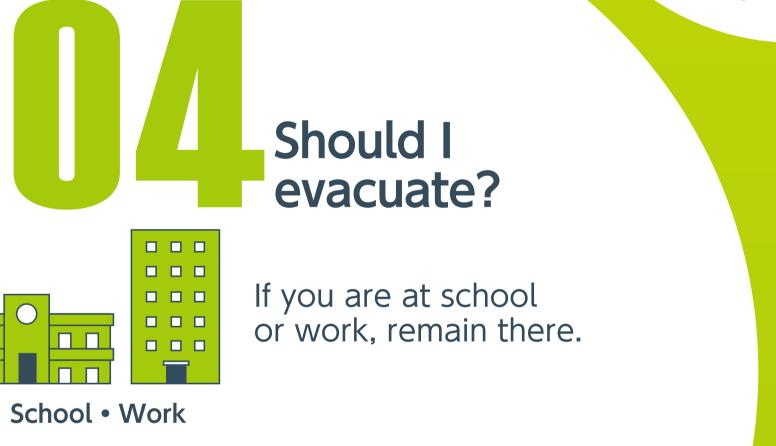
Station

**Evacuation Area** 

**Emergency Hospital** 

Check

your escape route.



**Emergency** 

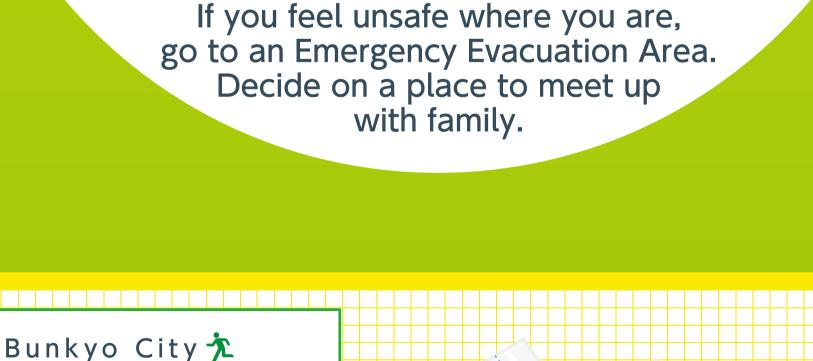
**Evacuation Area** 

Asahi Shinkin Bank

Tokyo Metropolitan

Komagome Hospital

Shinmei Branch



**Fire** 

Emergency

**Evacuation Area** Rikugien Gardens.

\_ \_ \_

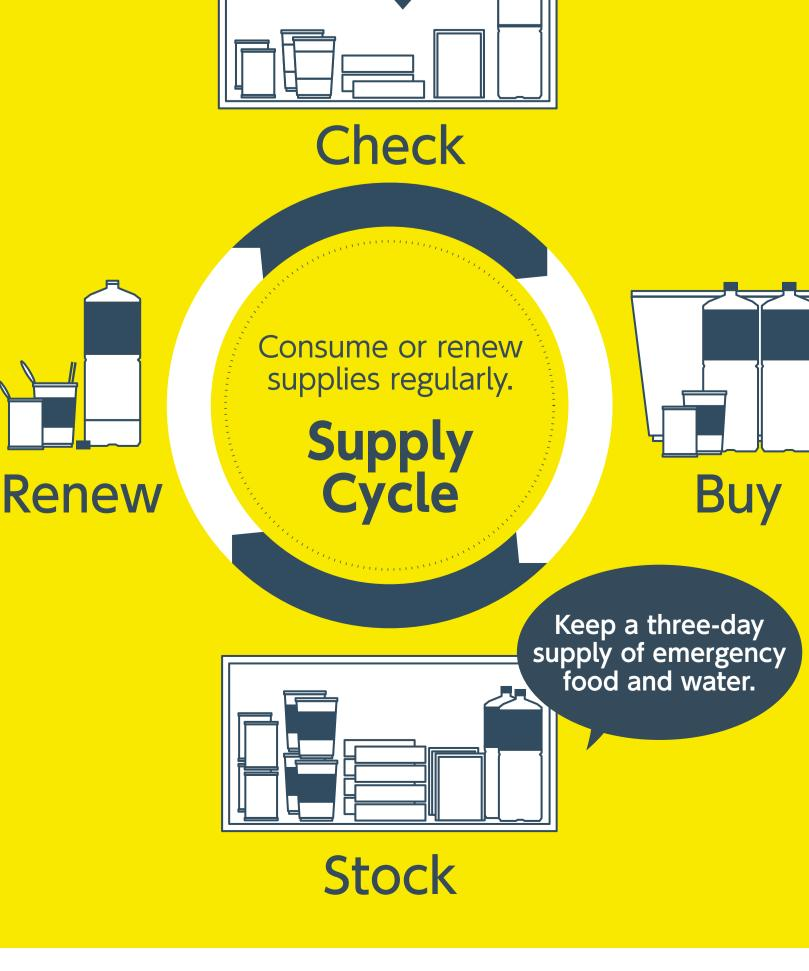
School • Work

**Emergency Evacuation Areas**.

Temporary Shelter for Stranded

Commuters Map





Reference:

Bunkyo City Disaster Prevention Map, Bunkyo City Community Disaster Prevention Activities Manual, Cabinet Office Disaster Management website

1-19-1 Mukogaoka, Bunkyo, Tokyo 113-8668 http://www.u-bunkyo.ac.jp © Bunkyo Gakuin University



Issued March 1, 2016